

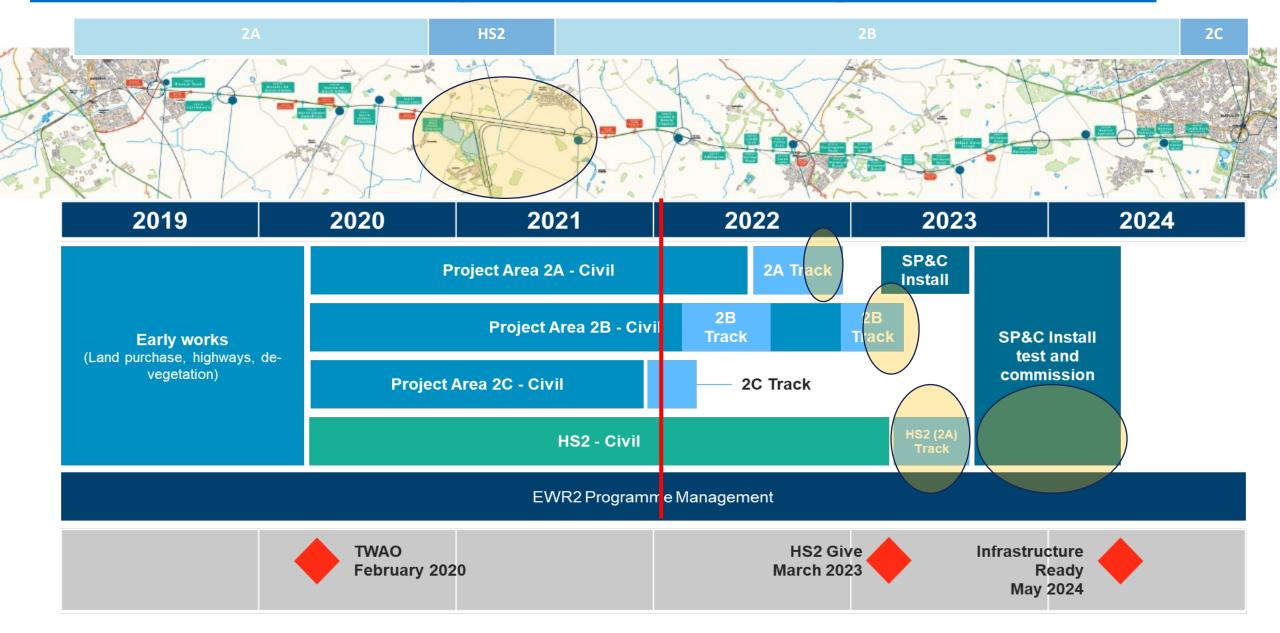
#### **Calvert Area Liaison Meeting**

27/01/2022





#### **CALM Area - summary construction programme 2022-23**



#### **Key issues - mud on roads**

 EWR2 Mud Mitigation Plan issued in December 2021

 Focus on preventative primary measures inside compounds / haul road accesses:

- Regular inspection,
- Compound traffic segregation,
- Wheel dip wash & underframe jet wash
- Compulsory stand to drain
- Gateman check before dispatch
- Secondary measures in place of sweeping / washing
- Close liaison with Parish Council representatives, BC EWR stakeholder and community lead and BC Hs2 and EWR Marshall to keep abreast of changing conditions





#### **Key issues - driving behaviours**

- Focus on continuing preventative measures:
  - EWR2 Driving Policy re-briefed 4 weekly
  - EWR2 Driving Alerts briefed weekly
  - Gatemen / oyage control reinforcement
  - Increased signage and speed awareness cameras
  - Regular dialogue with supply chain senior management
- EWR2 Traffic ambassadors moved to mixed overt & covert operations in close liaison with BC Hs2 and EWR traffic marshalls
- Secondary punitive measures deployed include:
  - Supply chain prioritisation for contracts
  - Removal of suppliers / individuals
  - Individual disciplinary action





#### **Key issues - condition of roads**

- EWR2 Survey & Repair schedule updated Dec 2021
- Herds Hill / Main Street / QCR all completed to BC agreed patch specs.
- Overlay repair and verge repairs completed on QCR to BC agreed spec.
- Focus on continuing inspection, close liaison with BC Hs2 and EWR traffic marshall and any required patching between June and August 2022/23:
  - Sandhill Road
  - Ox Lane / Hogs Lane South end
  - Verney Road
- Primary preventative measures include maximised use of trace and haul roads though next 6-8 weeks has intensive earthworks traffic in some areas



Herds Hill / Main Street patch repairs 10-21



QCR Patch & Overlay repairs 12-21

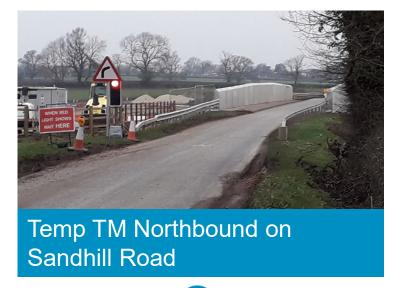


#### Sandhill Road overbridge

- Additional measures suggested following the Road Safety Audit 3 (RSA3)
- The design has been discussed with BC and a formal meeting will confirm final measures.
- Proposed measure is a priority give way, with some local widening of the highway at the bridge location only.



Temp TM Southbound on Sandhill Road







Poundon/Marsh Gibbon Twyford

### **Buckingham Group Earthworks**





OXD29A Charndon open date TBC

OXD33A Marsh Gibbon Landing slab area prepped

## Footbridges





Capping slab and Mass concrete poured

Brickwork repairs

#### **OXD31 Marsh Gibbon/ Poundon**





#### OXD 34 Bicester Road, Marsh Gibbon

Full road closure from 14/03/2022 to 17/06/2022

#### **Future Works**

- Bridge deck removal/ demolition
- Strengthening and upgrading the bridge for use for another 120 years
- Cantilevered walkway installation





# OXD25 Sandhill Road

#### **Completed works:**

- Southern Gas Networks have replaced a 50m section of a high-pressure gas main
- EWRA strengthened and upgraded Sandhill Road bridge
- The construction of the Network Rail access point for future maintenance work access once the line is open

#### **Future works:**

- L-unit copers ongoing under single lane closures
- Formal mitigation proposal in development following review with BC Highways team



# EWR Road Closure Updates

Station Road, Launton Closure until **25/04/2022** complete bridge construction with highway diversion

Bicester Road, Launton, Speed Reduction until 28/09/2023

Bicester Road, Marsh Gibbon Road Closure from 14/03/2022 to 17/06/2022 Bridge construction works.

Bicester Road, Launton Road Closure from 11/04/2022 to 27/05/2022

#### **Bridgeworks**

Street To Poundon, Stratton Audley Road Closure on 02/02/2022

4-way traffic lights on Verney Road, Middle Claydon until 27/05/2022

Verney Road, Middle Claydon temporary speed reduction until 28/04/2023

Verney Road Closure from 31/01/2022 to 04/02/2022













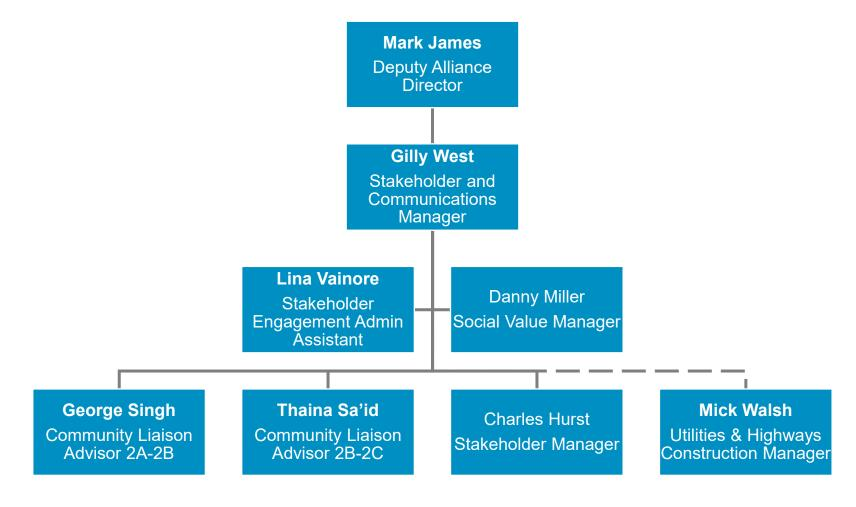
# What can we do for you?

 If you have any thoughts and suggestions for community projects that we may be able to get involved with, please contact:

publicinformation@ewralliance.co.uk



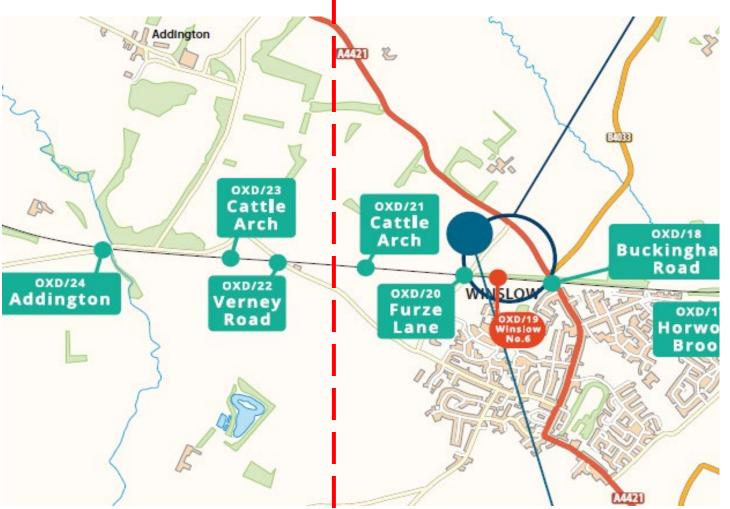
#### The Alliance Stakeholder Team





# **Project Sections**

George Singh 2A-2B Bicester to Verney Road Thaina Sa'id 2B-2C Furze Lane to Bletchley





# Contact Us





- First Point of Contact:
   Community Liaison Officer Thaina Sa'id <a href="mailto:bsaid@ewralliance.co.uk">bsaid@ewralliance.co.uk</a> / 07385368661
   Stakeholder Manager Gilly West <a href="mailto:gillywest@ewralliance.co.uk">gillywest@ewralliance.co.uk</a>
- 24/7 Network Rail Helpline 03457 11 41 41
- Online portal and live chat <a href="www.networkrail.co.uk/contactus">www.networkrail.co.uk/contactus</a>
- Email <u>publicinformation@ewralliance.co.uk</u>



